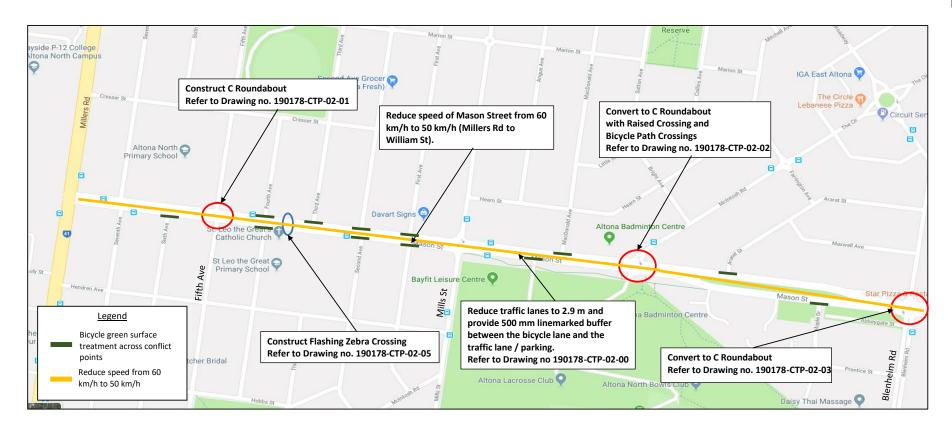
Mason St - between Millers Rd & Blenheim Rd





1st Floor 132 Upper Heidelberg Road IVANHOE VIC. 3079 P.O. Box 437 IVANHOE VIC. 3079 Tel (03) 9490 5900 Fax (03) 9490 5910 www.trafficworks.com.t

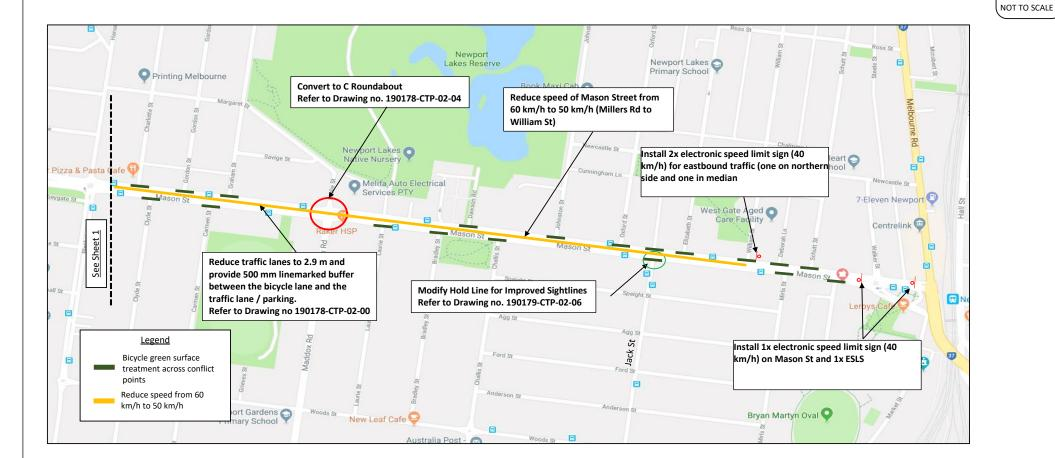
MASON STREET (MILLERS RD TO BLENHEIM RD) HOBSONS BAY CITY COUNCIL

KEY DIAGRAM



DATE OF ISSUE 19/11/2019

Mason St - between Blenheim Rd & Melbourne Rd





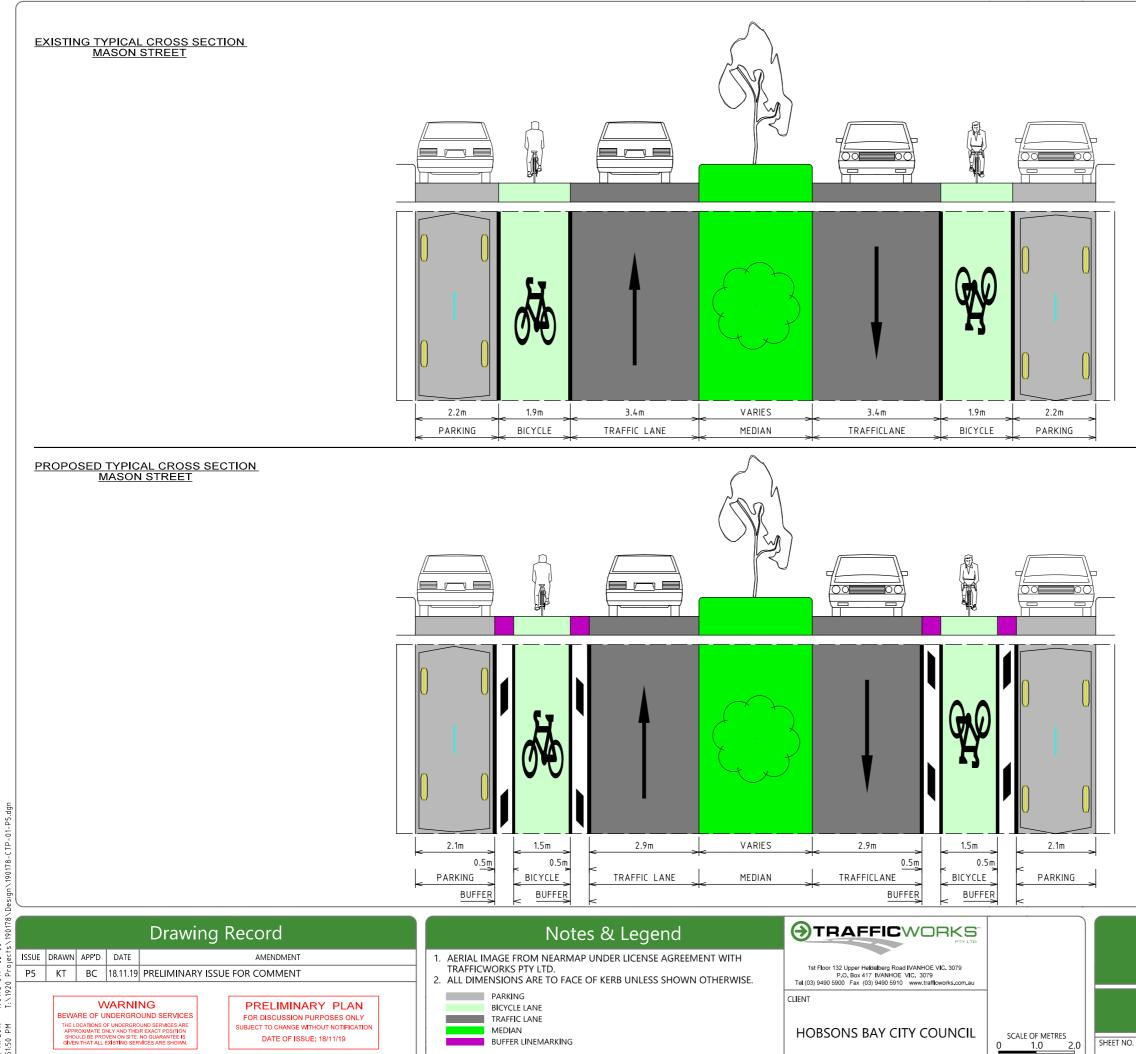
1st Floor 132 Upper Heidelberg Road IVANHOE VIC. 3079 P.O. Box 417 IVANHOE VIC. 3079 Tel (03) 9490 5900 Fax (03) 9490 5910 www.traffcworks.com.a

MASON STREET (BLENHEIM RD TO MELBOURNE RD) HOBSONS BAY CITY COUNCIL

KEY DIAGRAM

DRAWN APP'D KT BCh

DATE OF ISSUE 19/11/2019



00 02-Ę. 190178-C T·\1920 18/11/2019 3:51:50 PM

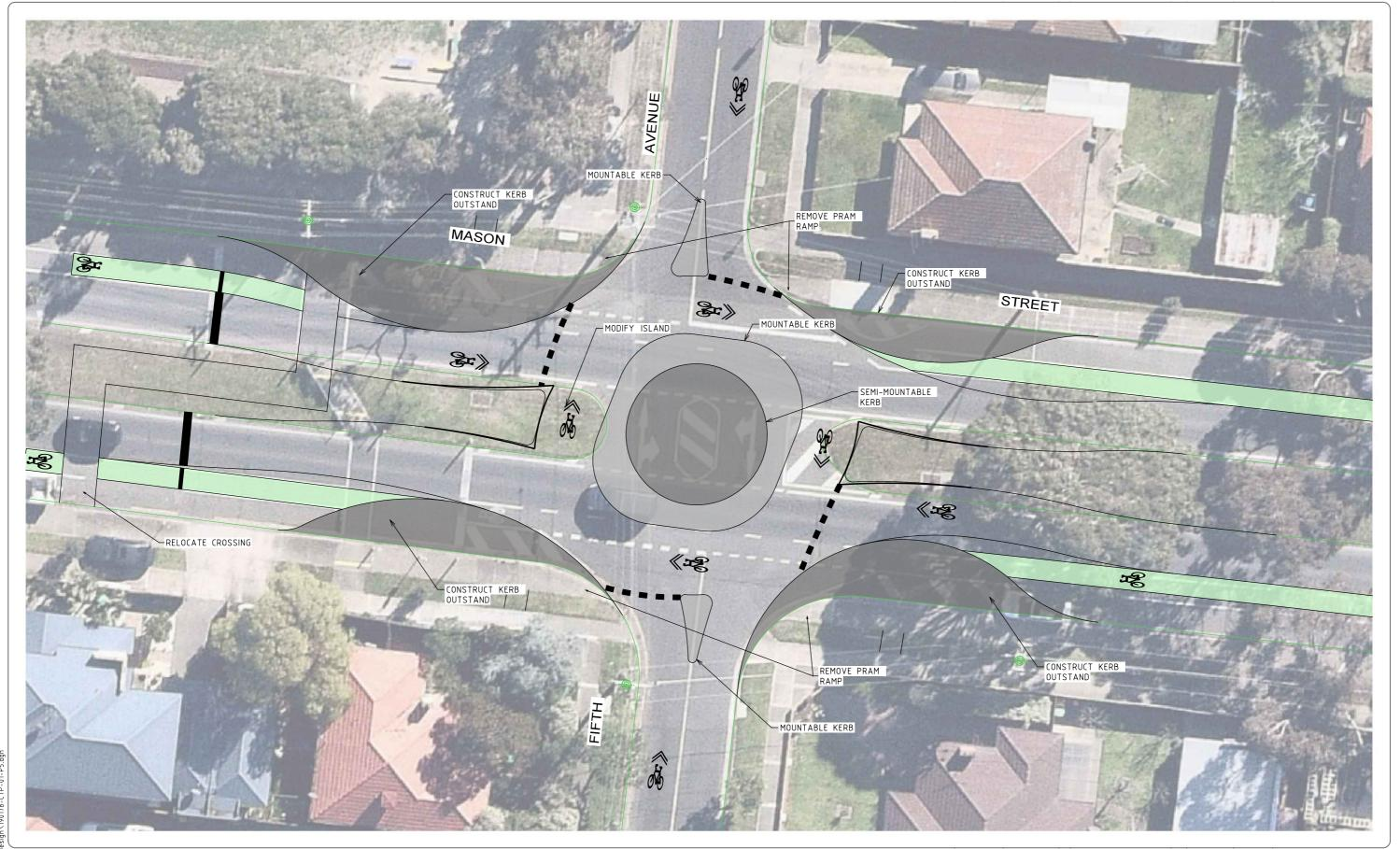
Mason Street

Hobsons Bay City Council

Typical Cross Sections

1

190178-CTP-02-00



Drawing Record						ng Record		Notes & Legend			
ISSUE	DRAWN	I AP	'P'D	DATE		AMENDMENT	1 [1. AERIAL IMAGE FROM NEARMAP UNDER LICENSE AGREEMENT WITH			
P5	KT BC 18.11.19 PRELIMINARY ISSUE FOR COMMENT			Y ISSUE FOR COMMENT	TRAFFICWORKS PTY LTD. 2. ALL DIMENSIONS ARE TO FACE OF KERB UNLESS SHOWN OTHERWISE.	1st Floor 132 Upper Heldelberg Road IVANHOE VIC. 3079 P.O. Box 417 IVANHOE VIC. 3079 Tel (03) 9490 5900 Fax (03) 9490 5910 www.trafficworks.com.au					
	WARNING PRELIMINARY PLAN BEWARE OF UNDERGROUND SERVICES FOR DISCUSSION PURPOSES ONLY SUBJECT TO CHANGE WITHOUT NOTIFICATION			FOR DISCUSSION PURPOSES ONLY							
SHOULD BE PROVEN ON SITE IN OGUARANTEE IS GIVEN THAT ALL EXISTING SERVICES ARE SHOWN.					NO GUARANTEE IS	DATE OF ISSUE: 18/09/19			HOBSONS BAY CITY COUNCIL	SCALE OF METRES	SHEET NO.

Mason Street / Fifth Avenue Hobsons Bay City Council

Concept Plan

DRAWING

2

190178-CTP-02-01



	Drawing Record	Notes & Legend			
SSUE	DRAWN APP'D DATE AMENDMENT	1. AERIAL IMAGE FROM NEARMAP UNDER LICENSE AGREEMENT WITH			
P5	KT BC 18.11.19 PRELIMINARY ISSUE FOR COMMENT	TRAFFICWORKS PTY LTD. 2. ALL DIMENSIONS ARE TO FACE OF KERB UNLESS SHOWN OTHERWISE.	1st Floor 132 Upper Heldelberg Road IVANHOE VIC. 3079 P.O. Box 417 IVANHOE VIC. 3079 Tel (03) 9490 5900 Fax (03) 9490 5910 www.trafficworks.com.au		
	WARNING PRELIMINARY PLAN		CLIENT	S S	
	WARNING PRELIMINARY PLAN BEWARE OF UNDERGROUND SERVICES FOR DISCUSSION PURPOSES ONLY THE LOCATIONS OF UNDERGROUND SERVICES ARE APPROXIMATE ONLY AND THERE RXCF TOOSINON SHOULD BE PROVEN ON STE. NO GUARANTEE IS GIVEN THAT ALL EXISTING SERVICES ARE SHOWN. SUBJECT TO CHANGE WITHOUT NOTIFICATION DATE OF ISSUE: 18/09/19		HOBSONS BAY CITY COUNCIL	0 SCALE OF METRES 0 5 10 SHEET N	NO.

Mason Street / McIntosh Road Hobsons Bay City Council

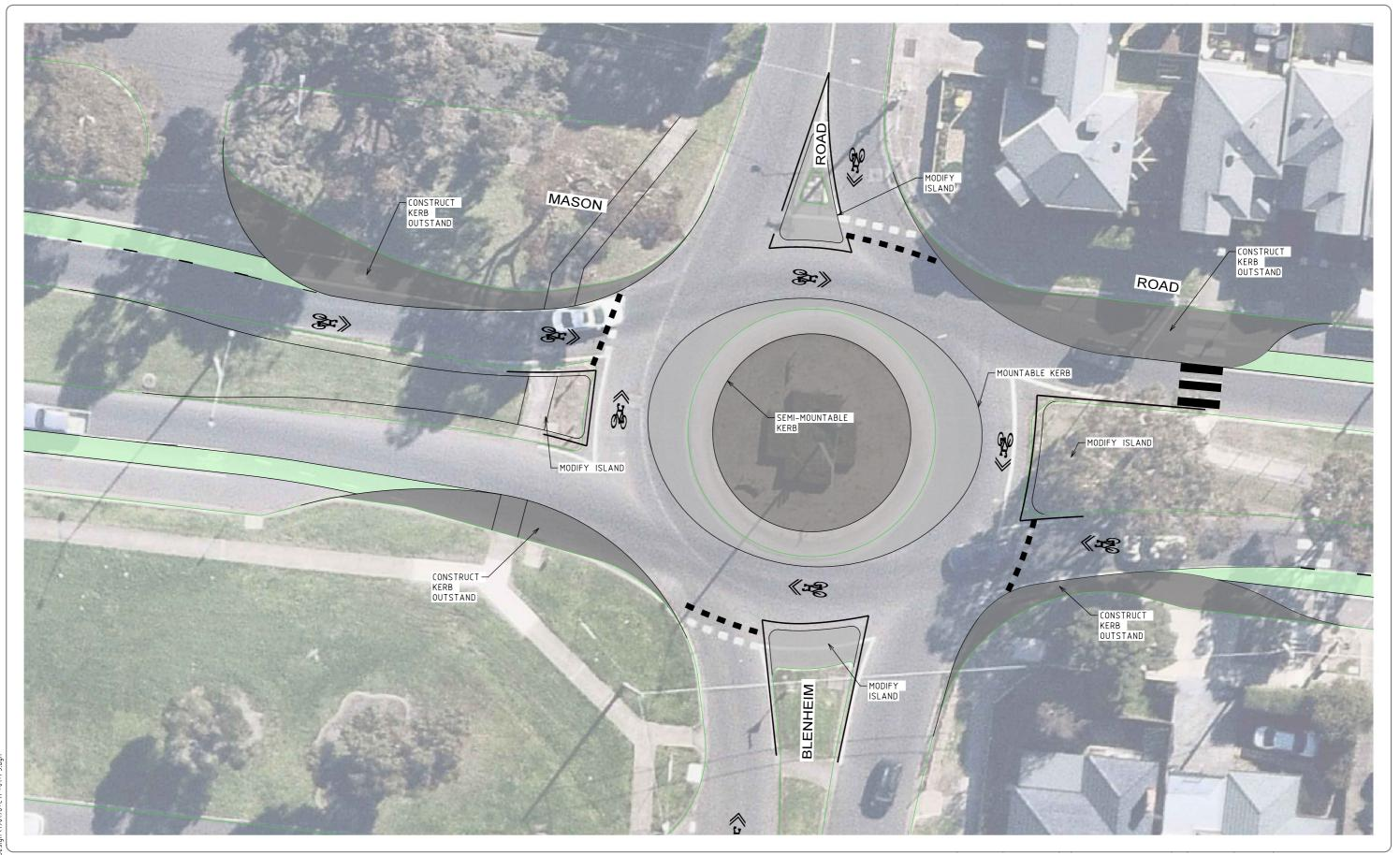
Concept Plan

DRAWING NO.

190178-CTP-02-02

ISSUE P5

3

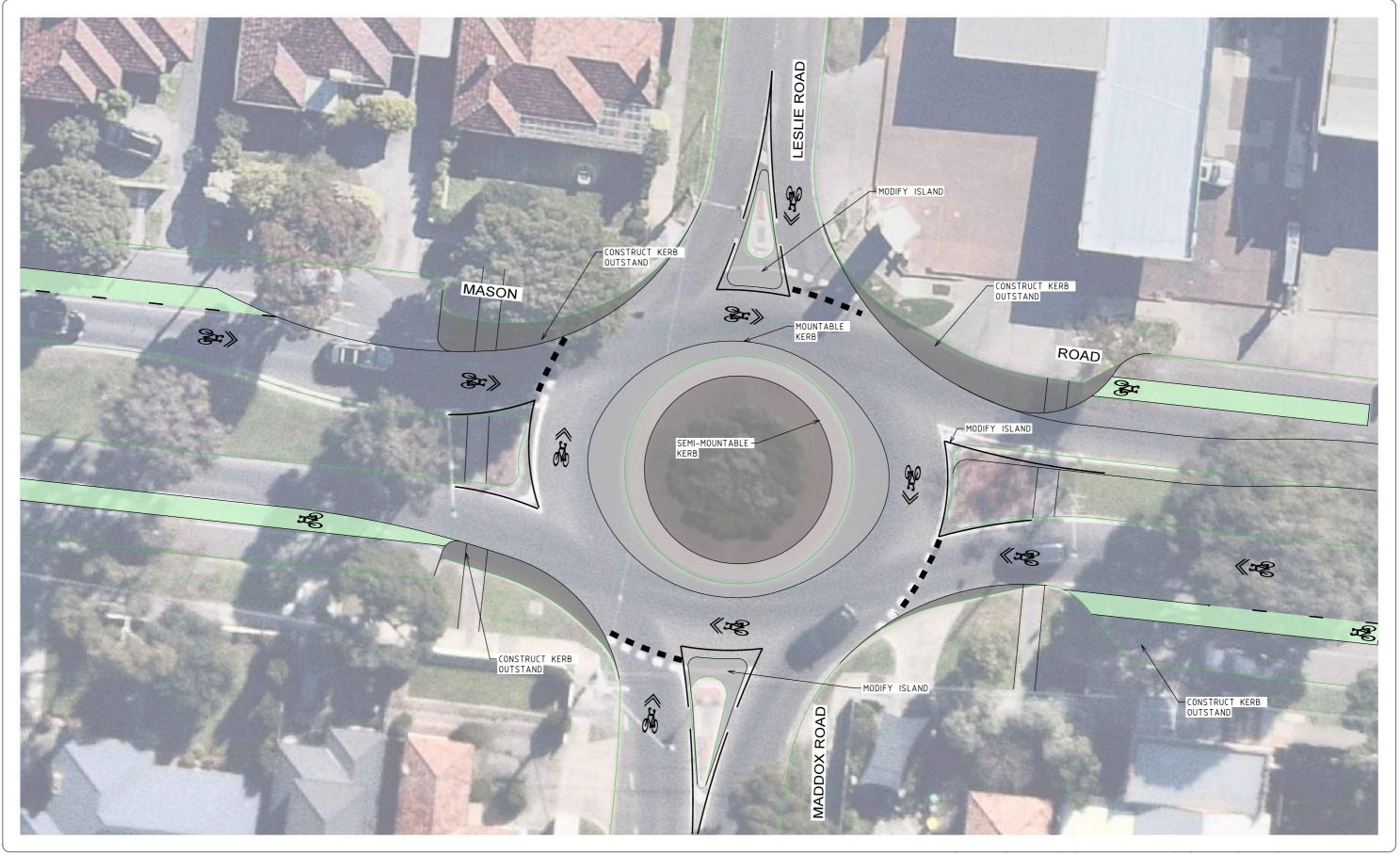


				Drawing Record	Notes & Legend			N
SUE	DRAWN A	DRAWN APP'D DATE AMENDMENT			1. AERIAL IMAGE FROM NEARMAP UNDER LICENSE AGREEMENT WITH			
°5	KT BC 18.11.19 PRELIMINARY ISSUE FOR COMMENT			PRELIMINARY ISSUE FOR COMMENT	TRAFFICWORKS PTY LTD. 2. ALL DIMENSIONS ARE TO FACE OF KERB UNLESS SHOWN OTHERWISE.	1st Floor 132 Upper Heldelberg Road IVANHOE VIC. 3079 P.O. Box 417 IVANHOE VIC. 3079 Tel (03) 9490 5900 Fax (03) 9490 5910 www.trafficworks.com.au		
	WARNING BEWARE OF UNDERGROUND SERVICES THE LOCATIONS OF UNDERGROUND SERVICES ARE APPROXIMMTE ONLY AND THEIR EXACT POSITION SHOULD BE PROVEND NOT IFE. NG CLARANTEE IS GIVEN THAT ALL EXISTING SERVICES ARE SHOWN.			JUND SERVICES FOR DISCUSSION PURPOSES ONLY DUND SERVICES ARE IR EXACT POSITION SUBJECT TO CHANGE WITHOUT NOTIFICATION NO GUARANTE IS DATE OF ISSUE: 18/11/10		CLIENT HOBSONS BAY CITY COUNCIL	SCALE OF METRES 0 2.5 5	SHEET NO.

Mason Street / Blenheim Road Hobsons Bay City Council

Concept Plan

190178-CTP-02-03



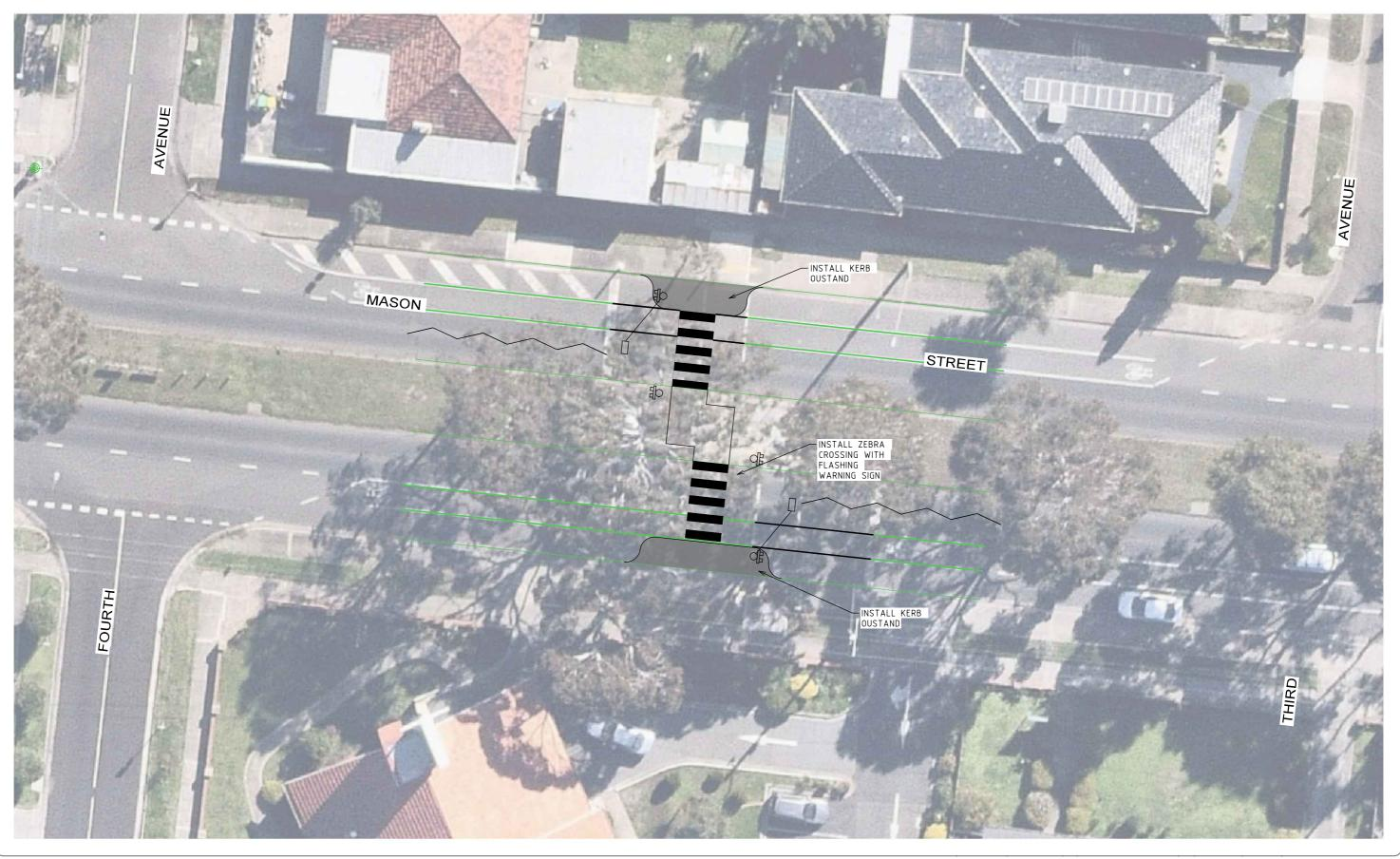
Drawing Record						Notes & Legend			
JE	DRAWN APP'D DATE AMENDMENT				AMENDMENT	1. AERIAL IMAGE FROM NEARMAP UNDER LICENSE AGREEMENT WITH			
5	KT	KT BC 18.11.19 PRELIMINARY ISSUE FOR COMMENT			E FOR COMMENT	TRAFFICWORKS PTY LTD. 2. ALL DIMENSIONS ARE TO FACE OF KERB UNLESS SHOWN OTHERWISE.	1st Floor 132 Upper Heldelberg Road IVANHOE VIC. 3079 P.O. Box 417 IVANHOE VIC. 3079 Tel (03) 9490 5900 Fax (03) 9490 5910 www.trafficworks.com.au		
	WARNING PRELIMINARY PLAN BEWARE OF UNDERGROUND SERVICES FOR DISCUSSION PURPOSES ONLY FOR DISCUSSION PURPOSES ONLY THE LOCATIONS OF UNDERGROUND SERVICES ARE FOR DISCUSSION PURPOSES ONLY FOR DISCUSSION PURPOSES ONLY						CLIENT		
APPROXIMATE ONLY AND THUR EXACT POSITION SHOULD BE PROVEN ON STEL NO QUARANTEE IS GIVEN THAT ALL EXISTING SERVICES ARE SHOWN. SUBJECT TO CHANGE WITHOUT NOTFICATION DATE OF ISSUE: 18/11/19							HOBSONS BAY CITY COUNCIL	SCALE OF METRES 0 2.5 5 SHI	HEET NO.

Mason Street / Maddox Road Hobsons Bay City Council

Concept Plan

5

190178-CTP-02-04



SCALE OF METRES SHEET NO.

6

Mason Street between Forth Avenue and Third Avenue Hobsons Bay City Council

Concept Plan

DRAWING NO.		
	190178-CTP-02-05	





LEGEND EXISTING FEATURES DESIGN BY TRAFFICWORKS



BEWARE OF UNDERGROUND SERVICES THE LOCATIONS OF UNDERGROUND SERVICES ARE APPROXIMATE ONLY AND THEIR EXACT POSITION SHOULD BE PROVEN ON SITE. NO GUARANTEE IS GIVEN THAT ALL EXISTING SERVICES ARE SHOWN.

PRELIMINARY PLAN FOR DISCUSSION PURPOSES ONLY SUBJECT TO CHANGE WITHOUT NOTIFICATION DATE OF ISSUE 28/10/2019

GENERAL NOTES:

1. Mason Street - Local road (speed limit 60 km/h) 2. Jack Street - Local road (speed limit 50 km/h) 3. Any signs not shown on these plans are intended to be retained 4. Installation of linemarking to be in accordance with VicRoads Standard Specification 721 - Pavement Markings



1st Floor 132 Upper Heidelberg Road IVANHOE VIC. 3079 P.O. Box 417 IVANHOE VIC. 3079 Tel (03) 9490 5900 Fax (03) 9490 5910 www.trafficworks.com.a

ISSUE

P1

MASON STREET / JACK STREET INTERSECTION HOBSONS BAY CITY COUNCIL

CONCEPT SKETCH PLAN

CLIENT DRAWING NO. HOBSONS BAY 190178-CTP-02-06

